

## LEGEND

• Trailheads

Steams/Washes

Lakes/Rivers

Canals

Major Roads

- Limited Access
- Highways
- Secondary Roads
- ---- Other
- Highway Ramp
- ----- Railroad
- Municipal Boundaries

Public Lands

- State Lands
- National Park Service
- US Bureau of Land Management
- Bureau of Reclamation
- US Forest Service
- City Property
- Mesa County

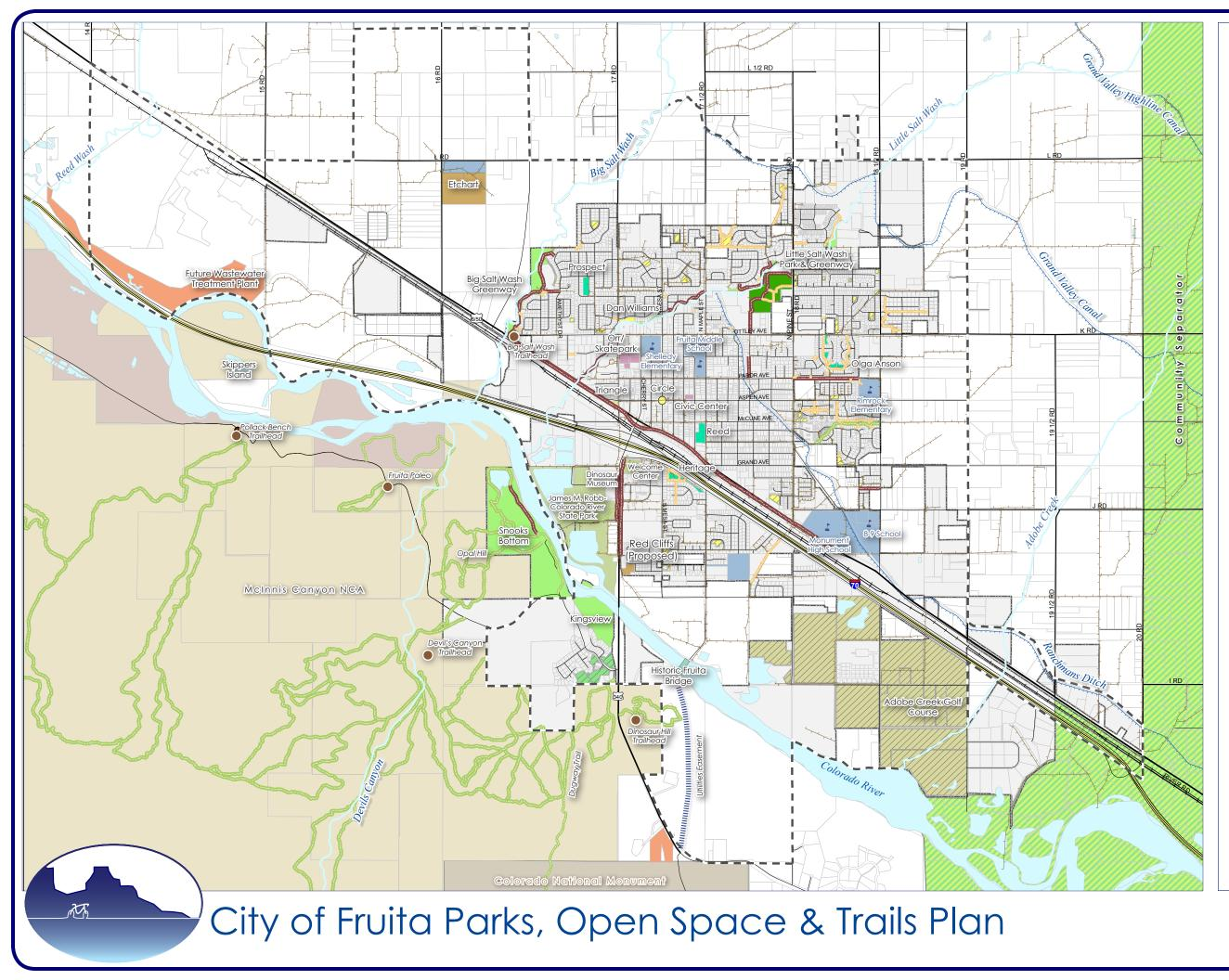
Existing Riverfront Trail

Planned Riverfront Trail



December 2009

EDAW AECOM



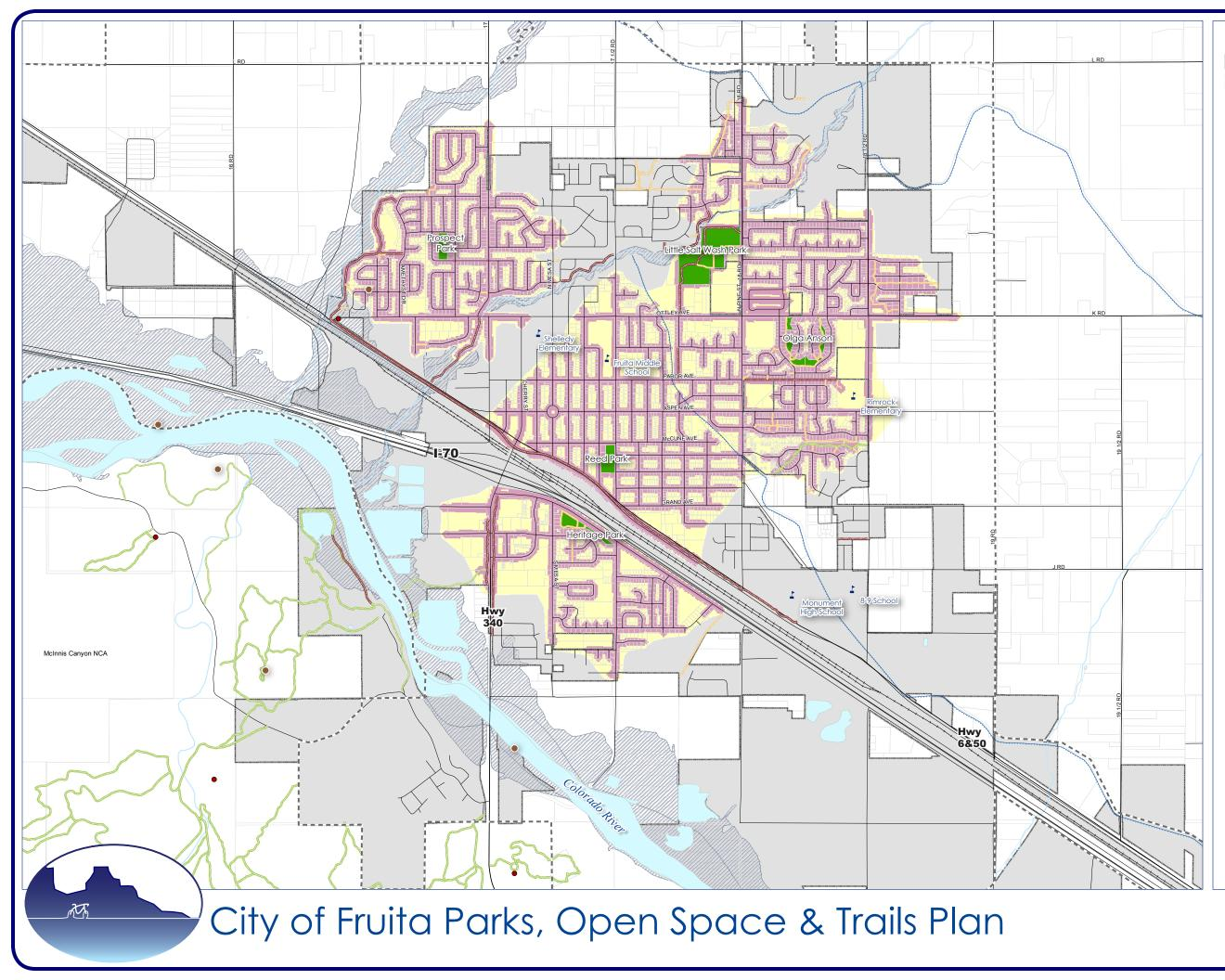
### LEGEND Boundaries City Limits 1 - -Urban Growth Boundary Schools School Property Trail Network Trailheads Existing Trails Primary Local Unpaved Utilities & Hydrology Canals Washes Drainages Private Parks and Open Space Golf Course HOA/Pocket Park Open Space Target Area for Private Open Space Fruita Public Lands Community Park Neighborhood Park Pocket Park Open Space Trail ROW Special Purpose Undeveloped Parkland Other Public Lands Colorado Division of Wildlife National Park Service US Bureau of Land Management US Bureau of Reclamation State Lands

# **Map 2: Existing Resources**

December 2009

EDAW AECOM

Miles



## LEGEND

City Limits

Urban Growth Area

Parcel Boundaries

100-Year Floodplain

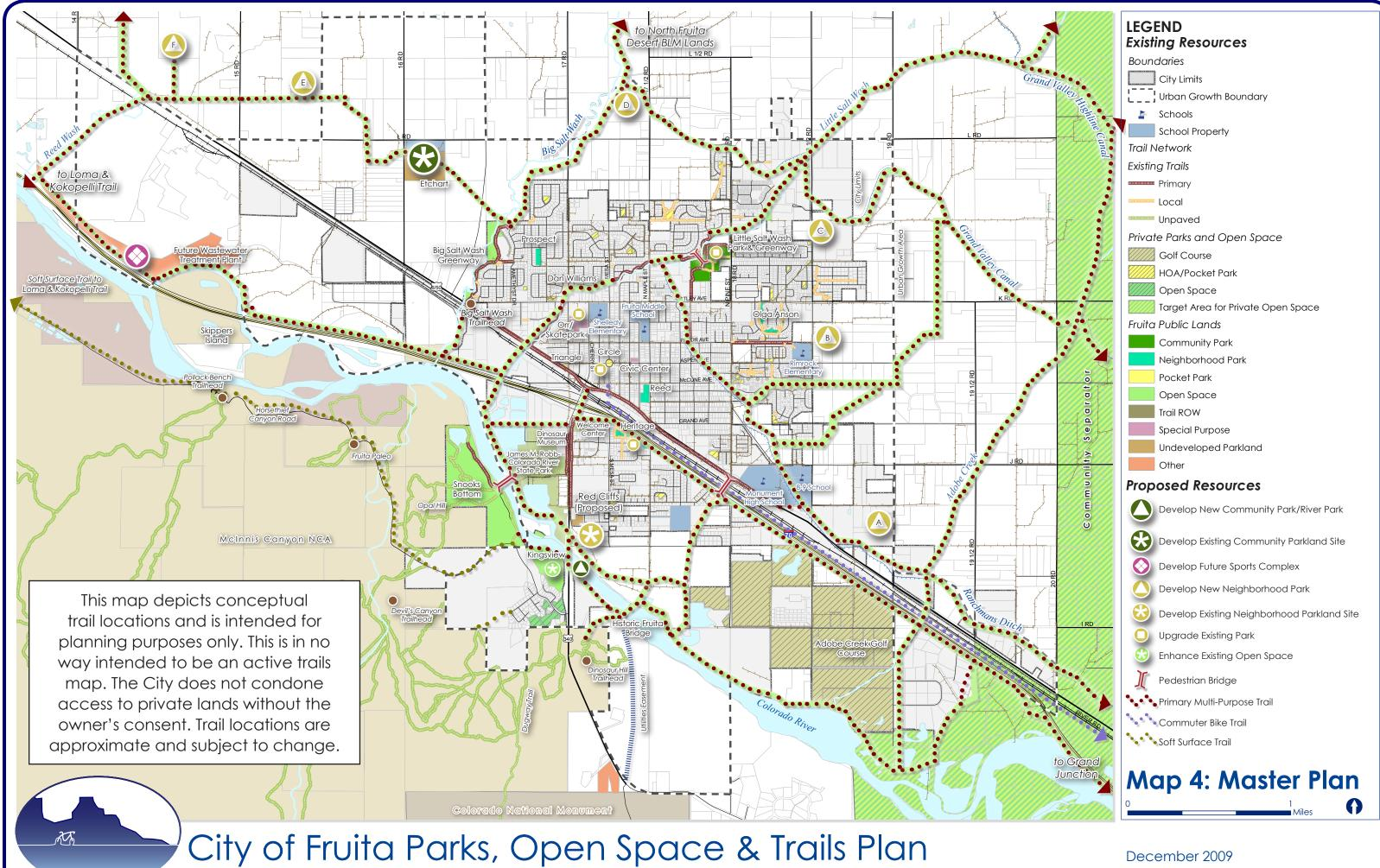
Schools

- Trailheads
- Primary Multi-Purpose Trail
- Neighborhood Trail
- Soft Surface Trail
  - Neighborhood and Community Parks
  - Half Mile Walking Routes
  - Half Mile Service Area



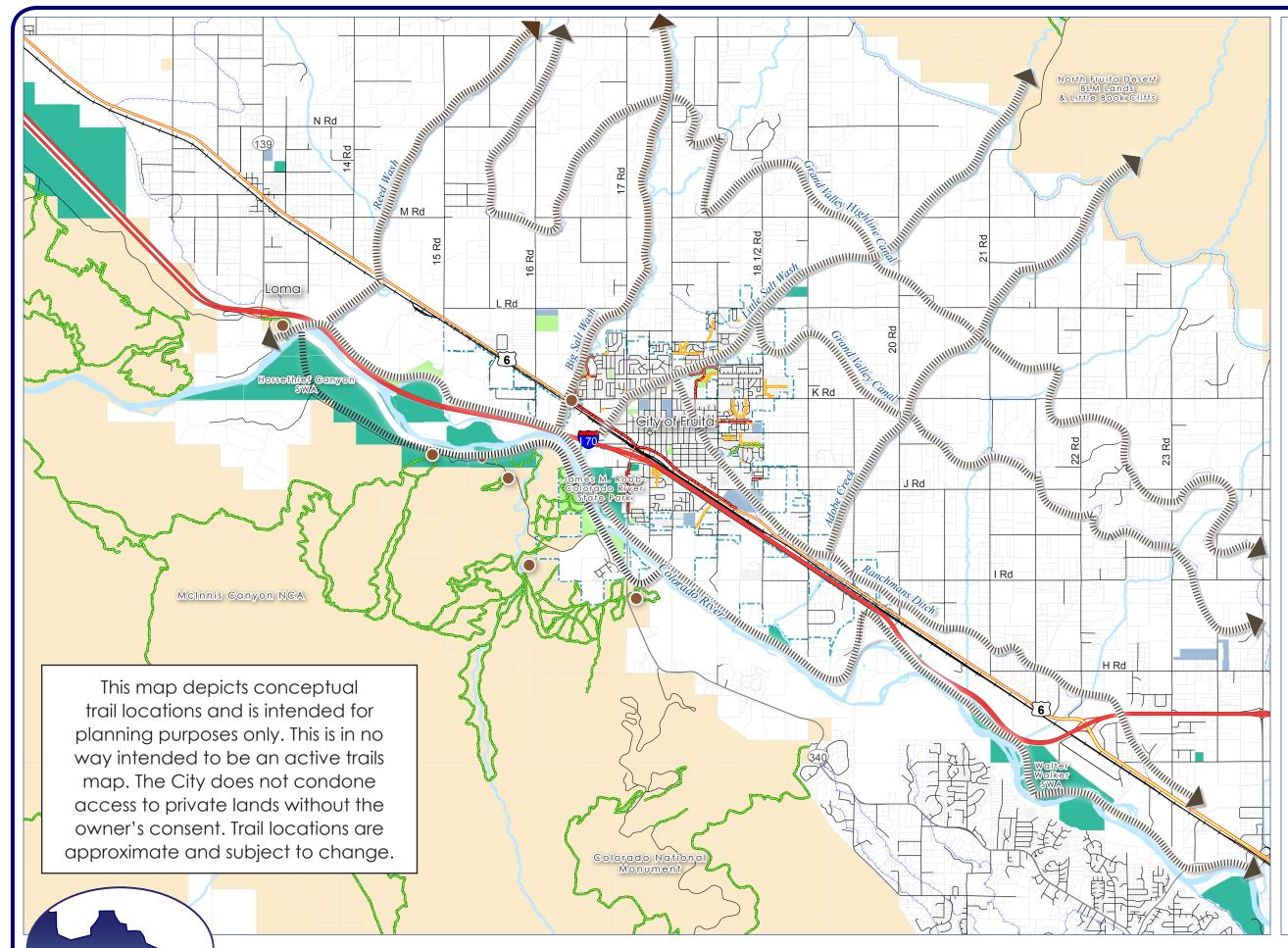
EDAW AECOM

0



December 2009





City of Fruita Parks, Open Space & Trails Plan

AT

# LEGEND

City Limits

Trailheads

#### **Existing Trails**

----- Primary

Neighborhood

---- Soft Surface

---- Steams/Washes

Lakes/Rivers

- Canals

### Land Ownership

City of Fruita

- School District
- State of Colorado

Federal

Annunuty.

Trails of Regional Signficance

# Map 5: Regional Trails Vision

1 Miles

December 2009



0

Horsethief Canyon SWA

Melnnis Canyon NCA

This map depicts conceptual trail locations and is intended for planning purposes only. This is in no way intended to be an active trails map. The City does not condone access to private lands without the owner's consent. Trail locations are approximate and subject to change.

AT

# City of Fruita Parks, Open Space & Trails Plan

Colorado River



# LEGEND

City Limits

• Trailheads

## **Existing Trails**

----- Primary

- ----- Soft Surface
- Lakes/Rivers

- Canals

#### Land Ownership

- City of Fruita
- School District
- State of Colorado
- Federal

Proposed Riverfront Trail

# Map 6a: Riverfront Trail Plan

December 2009



0.25 Miles

Tt a 6 This map depicts conceptual trail locations and is intended for planning purposes only. This is in no way intended to be an active trails map. The City does not condone access to private lands without the owner's consent. Trail locations are

# City of Fruita Parks, Open Space & Trails Plan

AT.

approximate and subject to change.



# LEGEND

City Limits

• Trailheads

## Existing Trails

----- Primary

- ---- Neighborhood
- ---- Soft Surface
- ---- Steams/Washes
- Lakes/Rivers

- Canals

#### Land Ownership

- City of Fruita
- School District
- State of Colorado
- Federal

Proposed Riverfront Trail

# Map 6b: Riverfront Trail Plan

December 2009



0.25 Miles

omments
roposed pond
) separate parcels; playground area with sea
ben field
) separate parcels; open space with trees, tra
dditional toddler swings
azebo with picnic tables; grills and benches
pen Field with meditative garden
post Covered pergola
dditional Sandboxes
) approx. 1 acre. Parcels of open turf area
wings; jungle gym; slide
mall turf and gravel area with trail
wings; Climbing "spider"
rass with trees and trail
azebos at pond area

seating	
seating	
seating	
trail and turf	
seating trail and turf ss	

					_									_			_								_	_	_		
Appendix A: City of Fruita POST M	laster Plan			Drinking r	Baseball Field	Multi-Use End	Basketball Court Tense	Volleyball	lking PathiPaved Trail	Playground	Picnic Tables	Multing	Museum/Hist	Recreation Center	Community Center	Water-play E	Natural Environme	Concess: Rooms/San-o-left	Bike Parking	Barbecues Horee	Climbin	Off-street B.	Phitheat Lot	Pog Parkon-	Skatepark	In-Line Hockey	Sculpture	Fishing	8
December 2009				۵	Baç	Nu l	Ba <sub>s</sub> Ter	No.	T <sub>o</sub> r	Pla	Pic	M	Mu	Rec	ð	Wa	Nat Roc	ပိပ	Bik	Bar Hoj	้เรื่	0 <sup>ff</sup>	A A	ŝ	Ske N			Fis	
Name	Total Ac.	Devel. Ac.	Trail Miles																										Comments
PARKS - COMMUNITY PARKS			÷								•																		
COMMUNITY PARKS																													
Little Salt Wash Park	22.77	18.00	0.85		1 3	1			x	x							x					x					x		Park is being developed in phases. Future p concessions, shelters / pavilion.
Total Community Parks Acreage	22.77	18.00																											
SPORTS COMPLEXES			_	_																								_	
Tennis Courts at 8/9 School				х			2															х							City of Fruita maintained and used by schools
Total Sports Complexes Acreage	0.00	0.00																											
Total Community Parks/Sports Complexes Acreage	22.77	18.00																											
PARKS - SPECIAL PURPOSE PAR	ĸs																												
Civic Center	1.87	1.87																				х	х			x			Drinking fountain and bathrooms in Civic Cer
Ore (future Rec. Center)	4.47	2.40									х				х							х			х				Location where the Fruita Community Recrea
Total Acreage Special Purpose Parks	6.34	0.00																											
Total Acreage - All Parks	47.94	4.27																											
OPEN SPACE																													
NATURAL AREAS/CORRIDORS																													
Snooks Bottom Open Space	112.89		0.46						х								х х											х	
Mountain Lakes	173.30															1	x x											x	Mountain Lakes are about one hour away - d available.
Little Salt Wash Greenway Big Salt Wash Greenway	11.48 19.73																_			_					_	_	_		
Kingsview	47.76	26.00															x												
Total Natural Areas/Corridors Acreage	365.16	0.00																											
REGIONAL OPEN SPACE																													
Total Regional Open Space Acreage	0.00	0.00																											
OTHER OPEN SPACE AREAS - NO		VNED		· 1	•						·																		·
Total Acreage - Other Open Space Areas - Non-City Owned		N/A																											
Total Acreage - All Open Space	365.16	N/A																											
RECREATION CENTERS, GOLF CO	OUR <u>SES, A</u>	ND OTH	IER RE	sou	RCES						ċ																		
CDOT Visitor Center (Helicopter Minor)	5.24	5.24				x			x		x x						x	x	x			x				x			
Dinosaur Museum	3.49	1.00		х				$  \top$			х		х		1			1			$\begin{bmatrix} 1 \end{bmatrix}$		Γ						
Adobe Creek National Golf Course	217.69																												Private but open to the public
Total Recreation Centers, Golf Courses and other Resources Acreage	226.42	1.00																											

phases include drinking fountains, tot lot, bathrooms,
bls
enter
eation Center will be constructed.
drive-time. Mountain biking and some camping

Appendix A: City of Fruita POST M	aster Plan			inkin	Baseball Field	ftball Field	Baskerhou		Wallang Para	Tot Lot	<b>Yground</b>	cnic Tables	Ulion/Picnic Shere	Iseline and Court	Recreation Contral Site	Community Center	Vater Pool	Natural E. Cature	Rest Roomer	Concession		barbecues Horson	Climbing	-Street -	Amphithese Parking Lot	g Parkoner	Skatepark	In-Line Hockey	Art/Sculpture	cisc Golf Fich	Builte
December 2009				ā	Ba	8 🖉	Ba	202	M	Ř			Ĩ	Ň	Å	ပီ စီ	N <sub>a</sub>	Ş	Re	ပို		E S	้อี้	ő	Ā	ŝ	న్ -	\$	ξ Č	δ ü	2
Name	Total Ac.	Devel. Ac.	Trail Miles																												Comments
PRIMARY OFF-STREET TRAILS AN	ND TRAILH	IEADS																													
Big Salt Wash Trail			0.83						х																						
US 6/50			2.20																												
SH 340			0.55																												
Snooks Bottom			0.30						х																						
Little Salt Wash Park			1.36			_			х													_									
Sycamore			0.12						х																			_			
Little Salt Wash Trail			0.85	+	$\vdash$	_	+		х			_		$\left  \right $		_			_		_	+						_	_	_	Trail is part of the Little Salt Wash Park
Carolina Ave.			0.44	_						_	_	_				_			_	_	_	_				_	_		_	_	
Total Trails and Trailhead Acreage	N/A	N/A	6.65																												
UNDEVELOPED PARKLAND																															
Red Cliffs - Proposed	2.40	0.00																													
16 and L Roads - Proposed	27.00	0.00																													40 acre parcel recently purchased. 13 acres a set aside for parkland and other city uses.
Recreation Center	N/A																														To be developed at site of Ore Park
Wastewater Treatment Site	55.00																														
Total Undeveloped Parkland Acreage	84.40	0	,																												
SCHOOL DISTRICT RESOURCES																															
Sports Complex at 8/9 and High School				x	x	x	x	x x																x							Use of fields are limited to Sunday use. City of gymnasium use but again use is limited based have an indoor climbing wall and 5 lane lap per
Total School District Acreage	0.00	0																													
OTHER PUBLIC PARK & RECREAT	TION RESC	OURCES	(reaio	nal p	arks. f	fed/s	tate i	resour	ces.	etc.)																					
James M Robb Colorado River State Park	80.14	40.00	0.25						x		x x	< x						x	x	,	k x			x	x					x	Part of Colorado State Parks System. Park is Trail will run through this park. Park includes tent camping sites.
Colorado National Monument	N/A								x		×	< x		x				x	x	x >	x x			х	x						Unit of National Park System popular for tour visitor center, campgrounds, and day use are
McInnis Canyons, NCA	N/A																	x							x	x					Thousands of acres of BLM maintained lands Horeseback riding, hiking, etc.
North Fruita Desert	N/A																1	х										1			BLM maintained lands - mountain biking, hikir
Total Other Public Park and Recreation Resources	80.14																														
PRIVATE RECREATION RESOURC	1	.eague/ s	occer	club	сотр	olexes	s, etc	c.)															, , , , , , , , , , , , , , , , , , ,								
Total Private Recreation Resources Acreage	0.00																														
* - lighted facility "1" - acres/numb	or/mileo	"V" o	voilable	~	"D" ~	rono	and	"11/0		ndar		++-	-																		

\* = lighted facility "1" = acres/number/miles "X" = available "P" =proposed "U/C" = under construction

es are for a future elementary school and 27 acres are

ity of Fruita also works with the School District for ased on their schedule of events. High School does p pool..

k is within the City of Fruita limits and the Riverfront les beach area for swimming, and 60 RV sites and 13

purists and locals alike; contains numerous trails, areas

ds. Shares boundary with the City of Fruita.

iking and camping areas.