ORDINANCE 2022-07

AN ORDINANCE GRANTING A MAJOR AMENDMENT TO THE BURENHEIDE PLANNED UNIT DEVELOPMENT (PUD) GUIDE TO INCREASE RESIDENTIAL DENSITY AND ALLOWED RESIDENTIAL LAND USES IN A PORTION THEREOF

- **WHEREAS**, the subject property is located at 1138 18 ½ Road, Fruita, Colorado, is shown and described in attached **Exhibit A** and is comprised of approximately 7.62 acres (the "Property"), and
- WHEREAS, the City of Fruita received an application and project narrative dated October 24, 2021, and attached hereto as Exhibit B ("Application") to amend the existing Burenheide PUD Guide as it applies to the Property to allow for an increase in residential density and allowed residential uses as set forth in the Fruita Mews Planned Unit Development Guide attached hereto as Exhibit C, and
- **WHEREAS,** at their December 14, 2021 public meeting, the City of Fruita Planning Commission recommended approval of the Application to amend the PUD Guide, and
- **WHEREAS**, a public hearing was held by the City Council on February 1, 2022 for this major amendment request and Application, and
- WHEREAS, the Application requested that the Site Plan and Subdivision Plat be reviewed and approved administratively, and
- **WHEREAS**, the Application requested a variance from the City of Fruita Land Use Code ("Code") requirement of a minimum of two fully platted ingress/egress points (dedicated rights-of-way) and proposed just one fully platted ingress/egress point (dedicated right-of-way), and
- **WHEREAS**, the Application stated that the request for a major amendment was to allow for an affordable housing project, and
- **WHEREAS**, the City of Fruita Land Use Code ("Code") allows for a reduction in required parking for affordable housing projects, and
- **WHEREAS**, the City Council wanted to ensure that if the affordable housing project was not developed as set forth in the Application that the major amendment to the Burenheide Planned Unit Development Guide (PUD) Guide would be revoked,
- **WHEREAS,** the major amendment request meets all applicable approval criteria that must be considered for an Amendment to a Planned Unit Development Guide pursuant to Section 17.19.060(A) of the Fruita Land Use Code.

NOW THEREFORE, BE IT HEREBY ORDAINED BY THE CITY COUNCIL OF THE CITY OF FRUITA COLORADO AS FOLLOWS:

THAT the PUD Guide entitled, "Fruita Mews Planned Unit Development Guide" attached hereto as Exhibit C establishes the amended uses for the lot shown as Exhibit A.

THAT on or before July 15, 2022, there must be submitted to the City a final subdivision plat in accordance with the application and if the City does not receive such final subdivision plat by that time, the Fruita Mews Planned Unit Development Guide zoning shall be automatically revoked and the zoning of the Burenheide Planned Unit Development (PUD) Guide will be reinstated on the Property.

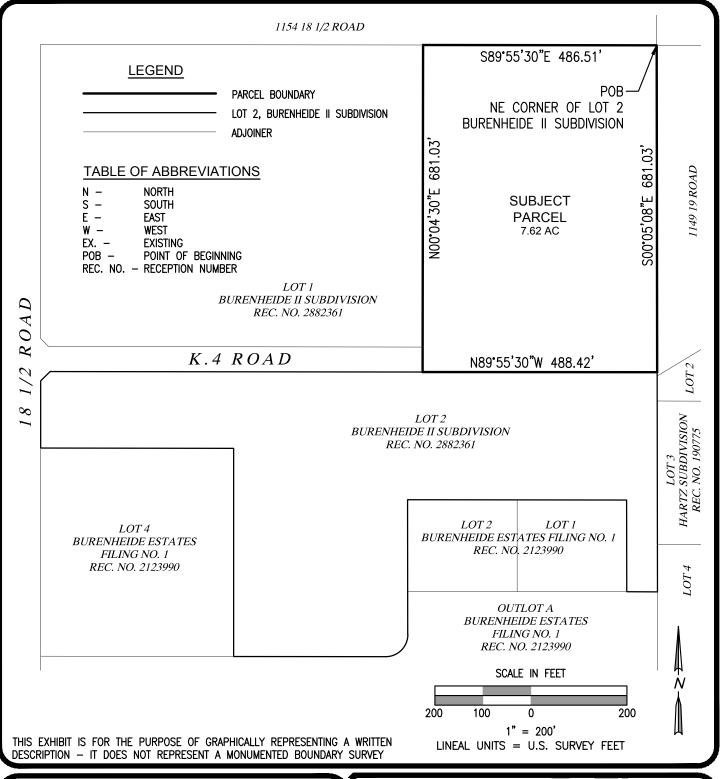
THAT the City Clerk is directed to:

- 1. File the original of this Ordinance and attached exhibits in the office of the City Clerk of Fruita, Colorado;
- 2. File one copy of this Ordinance and attached exhibits in the office of the Mesa County, Colorado, Assessor; and
- 3. File for record one certified copy of this ordinance and attached exhibits with the Clerk and Recorded of Mesa County, Colorado.

PASSED AND ADOPTED BY THE FRUITA CITY COUNCIL, THIS 1ST DAY OF FEBRUARY 2022.

ATTEST:	City of Fruita	
Margaret Sell, City Clerk	Joel Kincaid, Mayor	

Exhibit A



IndiBuild 1138 18 1/2 Road Boundary Description Exhibit

PROJECT NO: **F21-079**

DATE: 07/01/2021

DRAWN BY: ABL CHECKED BY: ABL

- Civil & Consulting Engineering
- Construction Management & Site Planning
- Feasibility Studies Permit Expediting
- T casibility oldales T citilit Exped
- Environmental Scientists
- Project Management
- Hydrologic Studies

Prepared By

CRTEX

ENGINEERING, INC.
861 Rood Avenue

Grand Junction, CO 81501
(970) 245-9051

FRUITA COLORADO

ORDINANCE 2022-07 EXHIBIT B

LAND DEVELOPMENT APPLICATION

Project Name: The Fruita Mews			
Project Location: 1138 18 1/2 Road Fruita, CO 815	521		
Current Zoning District: PUD	Requested Zone: PUD Amendment		
Tax Parcel Number(s): 2697-094-01-002	Number of Acres: 7		
Project Type:			
Property Owner: Omer Burnheide	Developer: IndiBuild IIc		
Property Owner:	Contact: Kimberley Coughlin		
Address: 1150 18 1/2 Road	Address: 4884 Briar Ridge Ct		
City/State/Zip: Fruita, CO 80521	City/State/Zip: Boulder, Colorado 80301		
Phone:Fax:	Phone: 303.817.6737 Fax:		
E-mail:	E-mail: Kim@indiBuild.com		
should attend all conferences/hearings, v information	coordinator for this application. The representative will receive all correspondence, and communicate all to the property owners.		
Owner Rep: Shopworks	Engineer: Vortex Engineering, Inc		
Contact: Chad Holtszinger	Contact: Robert Jones		
Address: 301 W. 45th Ave	Address: 861 Rood Avenue		
City/State/Zip: Denver, CO 80216	City/State/Zip: Grand Junction, CO 80501		
Phone: 720244.8402 Fax:	Phone: 970.245.9051 Fax: 970-245-7639		
E-mail: Chad@shopworkskarc.com	E-mail: rjones@vortexeng.us		
	the owner's representative, if designated, to act on owners regarding this application. rate to the best of my knowledge. 10-24-3		
Name of Legal Owner	Signature Date		
Name of Legal Owner	Signature Date		
Name of Legal Owner	Signature Date		
STATE OF COLORADO)) ss.	BRITTNEY LEE D'ANGELO NOTARY PUBLIC STATE OF COLORADO NOTARY ID #20164011380		
COUNTY OF MESA)	My Commission Expires March 30, 2024		
The foregoing instrument was acknowledged	before me this 24 day of October, 2021		
My Commission expires: 3-30 - 202	4 Notary Public		

Burenheide Planned Unit Development Amendment #1

Project Narrative

Applicants: IndiBuild/ Shopworks Architecture / Vortex Engineering Inc.

Owner: Omer Burenheide

Location: 1138 18 ½ Road, Fruita, CO 801521

Parcel #: 2697-094-01-002

Application Type: Zoning Map Amendment (Rezone)

Current Zoning: Burenheide PUD

Proposed Zoning: Burenheide PUD Amendment #1 / Fruita Mews PUD Guide

Future Land Use (Comp Plan): Residential (4-8 DU/Acre)

Intent

This application is to request a zoning map amendment (rezone) for a 7.62-acre portion of the existing Burenheide PUD to accommodate a new single-family attached attainable housing community known as "The Fruita Mews". This amendment includes changes in siting, bulk of structures, height and character of the site that was not foreseen at the time of the adopted Burenheide PUD in 2002. This request supports the Fruita in Motion Comprehensive Plan 2020's goal for a variety of housing types and infill development. The applicant's intent is to develop a modern community with a hometown feel that embraces the uniqueness of Fruita.

The following narrative addresses how this zoning map amendment request adheres to the following approval criteria for amendments to the Official Zoning Map:

1. The proposed amendment is compatible with surrounding land uses, pursuant to Section 17.07.080, and is consistent with the City's goals, policies, and Master Plan;

Response: The Fruita Mews PUD amends the existing Burenheide PUD to accommodate a new attainable housing community that will be approximately 7 dwelling units per acre. The current site has no significant structures and is used for grazing. The site lies immediately east of the new Monument Ridge Elementary School. Adjacent land uses include vacant land to the north and agricultural uses east and south. Future land uses for all adjacent properties, including the proposed site is identified as Residential (4-8 DU/Acre). According to *Fruita in Motion:*

"The Residential 4–8 land use category is intended for undeveloped areas where public infrastructure and services are available and proximal. This land use is also recommended for developed or semi-developed areas that are built out at a minimum of 2 units/acre...In areas designated as Residential 4–8, there should be a clear and easily recognized pattern with a regular order to the lots and a recognizable geometry to the spaces between buildings. Innovative neighborhood designs in this land use category are encouraged. Neighborhoods in this area can be developed up to 8 units/acre to incentivize developers to provide amenities such as parks and trail connections and different types of housing. Rather than a complex bonus density program to get up to the maximum allowed density, the new Land Use Code should outline the requirements so that up to 8 units/acre can be done as a use-by-right (p.32)."

Due to the existing context of the site, and the vision set forth within the *Fruita in Motion Comprehensive Plan 2020*, the proposed PUD amendment is compatible with surrounding land uses, is consistent with the City's goals, policies, and Master Plan.

2. The land to be rezoned was previously zoned in error or the existing zoning is inconsistent with the City's goals, policies, and Master Plan; or

Response: The existing Burenheide PUD was adopted in 2002, prior to the adoption of *the Fruita in Motion Comprehensive Plan 2020*. The Burenheide PUD set forth a set of development standards that were more suited for large lot single family detached dwellings and are incompatible with the proposed medium density single-family attached attainable housing community that the applicant plans to develop. This zoning map amendment is consistent with the City's recent adoption of *Fruita in Motion* sets forth a clear vision for a diversity of housing and infill development, specifically:

- The vacant parcel analysis shows that there is more than enough land within both the existing city limits and the UGB for Fruita to "grow from within" rather than continue to expand beyond its borders (p. 24.)
- This plan encourages a diversity of housing options. (p. 24)
- The current build-out of residential dwellings is well below the densities allowed for and intended by each zoning category. This contributes to an inefficient development pattern. City service provision (sewer, roads, etc.) is more fiscally prudent at higher density levels. (p. 24)
- An urban-rural edge defines Fruita as a freestanding community separate from Grand Junction. Edges discourage sprawling growth, encourage the preservation of rural areas, and allow for a more efficient use of infrastructure and urban services. Undeveloped parcels within the edge are encouraged to develop at higher densities than beyond the edge where rural densities are desired. An UGB depicts where moderate density development ends and rural density development starts (p. 26).
- The Future Land Use Map prioritizes infill over sprawling residential development at the edge of the city limits. The policies in this plan aim to spur residential development within the existing city limits and UGB (p. 26)
- Reconsider the value of zoning categories that allow between 1–3 units/acre (LLR, SFR, RR) and consider allowing either higher densities (4–8 units/acre) or lower densities (1 unit/10 acres) in these areas to create a more efficient development pattern with a more distinct edge. (p. 36)
- Consider allowing up to 8 units/acre for residential development outside of downtown.
 Additional density would be allowed in a new development for performance on the
 following measures: location (proximity to city center), amenities (open space, trail
 connections), size and diversity of housing types, and alternative street sections that meet
 certain criteria" (p. 37)

3. The area for which the amendment is requested has changed substantially such that the proposed zoning better meets the needs of the community; or

Response: The area has been envisioned for residential development since the adoption of the Burenheide PUD in 2002. Since that time, the area surrounding 1138 18 ½ Road has developed substantially. Brandon Estates to the South was annexed in 2006 and is currently being finished, Oak Creek to the east was annexed in 2019 and was recently developed. The Burenheide II subdivision and Monument Ridge Elementary School was completed in 2020. Other parcels to the southeast in the urban growth boundary are currently being planned for annexation and development.

In 2020, the *Fruita in Motion Comprehensive Plan 2020* was adopted setting forth a clear vision to grow from within and to prioritize infill development. The proposed PUD Amendment will enable the Fruita Mews attainable townhome community with an appropriate density of 7 dwelling units per acre, providing a diversity of housing options for future and existing residents of Fruita.

4. The amendment is incidental to a comprehensive revision of the City's Official Zoning Map which recognizes a change in conditions and is consistent with the City's goals, policies, and Master Plan; or

Response: Please refer to response to criteria #2.

5. The zoning amendment is incidental to the annexation of the subject property and the proposed zoning is consistent with the City's goals, policies, and Master Plan.

<u>Response:</u> The site is within the urban growth boundary and was annexed into the city in 2002. With a new elementary school, a new collector road, and new infrastructure the property has become more feasible and desirable for development. This proposed PUD Amendment replaces the Burenheide PUD and enables the development of a new single-family attached attainable housing community. All future development will be consistent with the City's goals, policies, and Master Plan.

Fruita Mews Community Overview

The Fruita Mews is a proposed attainable housing community consist of 50 rental townhomes for families located on a to-be subdivided approximate 7.62-acre northeast portion of 1138 18 ½ Road adjacent to the new Monument Ridge Elementary School the west. The site will remain north of K.4.



The Fruita Mews is designed to address the attainable housing needs identified in Fruita's recently adopted Comprehensive Plan - *Fruita in Motion*. The 1, 2- and 3- bedroom homes and rental rates are targeted to meet the needs of the current and projected Fruita residents. The Mews will be mixed income housing and create quality housing attainable to people earning between 30 and 120 percent of the area median income. The property will have on-site management and be managed by an experienced property management and maintenance team.

IndiBuild is negotiating partnerships with several local employers, agencies and nonprofits. IndiBuild has memorandums of understanding (MOU) with Mesa County Valley School District51 (D51) and Eureka!. IndiBuild is partnering with D51 to provide proactive outreach to teachers, as well as all D51 employees to streamline the availability list/application process for the Fruita Mews attainable housing and to provide a safe route to the school. IndiBuild has an MOU with Eureka! to provide after school programing that includes outdoor recreation (specifically on-site kid's bike skills clinics) and after school/summer programs focused on science, technology, engineering, arts, and math. Additional partnerships are under consideration with local businesses, including community bike shares/donations, bike maintenance classes, kid's farm to food programs, and other outdoor children's programming. Short-term rentals will not be permitted in The Fruita Mews. The Grand Valley Transportation Planning office and the Grand Valley Metropolitan Planning Organization will consider future route proximity for the proposed

development due to its density, attainability and proximity to a school. The developer of the property is IndiBuild LLC, a development company with over 100 years of collective experience in housing development, finance, planning and design. The development team will prepare and apply for 2022 Round 1 LIHTC award to the Colorado Housing and Finance Authority (CHFA) on February 1, 2022.

Proposed Fruita Mews Community Site Plan

The site design is responsive to surrounding uses, City of Fruita design requirements, the City's attainable housing goals, and the Colorado Housing and Finance Agency (CHFA). Keeping the design consistent with recent modifications in the Fruita Municipal Code and the City's recently adopted *Fruita in Motion Comprehensive Plan 2020* is intended to create a new community that achieves the vision, goals and policies in the comprehensive plan and help expedite review and approval of the Fruita Mews PUD.

The site plan proposes a total of 50 townhome units, with a gross density of 7 dwelling units per acre. A minimum of 3 units will be universally accessible. The final unit mix will be determined upon completion of a market study currently commissioned by Prior and Associates.

All units will have full kitchens with energy-star appliances, washer/dryer hook ups, and window coverings. Development amenities will include an approximately 1,300 sf community building. As envisioned the community building will have with centralized mailboxes, a computer lab, kitchen, lounge area and indoor/outdoor flex space for social events and after school programming and an expansive "back porch" with covered seating overlooking the outdoor site amenities on the southern green of the property. Site amenities are planned to promote community. The Fruita Mews will have a park-like setting with tree-lined streets, open-spaces and trails that circulate internally and to the adjacent school, and a large natural growth open space trail loop that will be designed to eventually connect to the proposed Canal trail system. The site will have community gardens, secure bike storage "bike barn", and a bike maintenance and cleaning station. 10 percent of the parking spaces on site will be electric vehicle charging ready parking spaces with electric infrastructure ready to site charging stations. Two of those parking spaces will have charging stations. The site will also have BBQ/picnic areas, nature play areas and a structured playground area.

Architectural Character

The architectural design for the Fruita Mews will be a "modern farmhouse" vernacular that relates to the "Mews" definition. Each of the buildings will front a green space or street and will include covered entrance porch that will provide a sense of arrival/place and relate to the pedestrian scale and pedestrian experience along the sidewalks. The townhomes are two-stories in the center and steps down to one story on each end, this provides a variety of roof forms that break down the scale of the building and give each home an identity. The community building and amenities will compliment to the overall style of the project and will become a hub of activities for the community.

Please refer to Fruita Mews PUD for architectural character images that accompany this narrative.

Allowed Uses and Bulk Standards

The Fruita Mews PUD Guide accompanies this PUD amendment request, includes changes in siting, bulk of structures, height and character of the site that was not foreseen at the time of the adopted Burenheide PUD in 2002. Deviations from the underlying bulk standards have been shown in the comparison table below.

Burenheide Planned Unit Development Amendment #1

Project Narrative

No changes to the uses by right in the Burenheide PUD (Ordinance 2002-17 recordation #2077021 on September 19, 2002) are being proposed with this PUD amendment for Fruita Mews.

Uses by Right:

- 1. Residential single-family detached dwellings
- 2. Residential single-family attached dwellings
- 3. Live/work home occupation units which combine residential and commercial uses in a single building
- 4. Regional detention/retention pond on outlying lot
- 5. Undeveloped space that may be used as part of the current ranching operation
- 6. Model Homes
- 7. Vehicular private driveways
- 8. Private access lanes
- 9. Temporary construction staging sites
- 10. Public Roads and utilities including cul-de-sacs, utility improvements, lines and mains, facilities, services and buildings
- 11. Additional uses determined to be similar to uses by rights listed above in the Declaration of Covenants, Conditions and Restrictions and homeowner's Associated agreements.

Bulk Standards	Fruita Mews PUD Amendment	Burenheide PUD
Min. Lot Area	21,78 OSF	21,78 OSF
SF Attached (townhomes)		
Setbacks		
Front	0' min.	25' min.
Garage Front Yard	N/A	25' min.
Side	5' min.	10' min.
Rear	0' min.	20' min.
Max. Building Height	30'	No specific standards
Max. Density	8 dus/ac max.	No specific standards
Max. Lot Coverage	70%	No specific standards

Parking	Required	Provided
Affordable Housing (Section	0.5 spaces per studio or 1-bedroom unit/	
17.39.030 are available for uses	10 (1-bedroom units) = 5 required	75
that advance the City of Fruita's	0.75 spaces per 2-bedroom unit/	
Comprehensive Plan.)	30 (2-bedroom units) = 23 required	
	1.25 spaces per 3-bedroom or larger unit/	
	10 (3-bedroom units) = 13 required	
Total	41	
10% of parking spaces shall be electric vehicle (EV) ready.		

Density Bonus (FMC 17.08)

"The project includes an internal trail network, a continuation of an existing trail network, or the continuation of a bike lane system internal to the project and along adjoining rights-of-way. The bike and trail amenities must be at least 500 feet of linear length to qualify for this bonus. On-site trails and/or sidewalks shall be extended to existing off-site trails, sidewalks, or parks if the extension is less than two hundred (200) feet in length. An easement, or other form acceptable to the City Attorney, shall be required with the first phase or first filling of the subdivision to ensure the space is permanently designated as a trail. a. Walkways, trails and other forms of pedestrian access shall form an interconnected system serving as access to open space, common area and other pedestrian destinations."

"A mix of housing types are proposed with a minimum of twenty (20) percent of the dwelling units being single-family attached, duplexes and/or multi-family units. The unit types shall be dispersed within the development, and a site plan shall be recorded to ensure that the final buildout reflects representations in the density bonus review."

The overall site plan includes a proposed gross density of the development is approximately 7 dwelling units per acre, all townhomes. The proposed site plan has two elements that allow for bonus density per 17.08:

- 1. Townhomes make up over 30% of the site in the proposed site plan.
- 2. The site plan proposes an interconnected network 1,500 feet of trails and 3,700 feet of sidewalk.

Community Outreach:

The Fruita Mews team has been meeting with City Staff, residents, and businesses since November of 2020. An online outreach meeting was held on July 6, 2021 at 3 PM. The meeting was noticed in the Grand Junction Sentinel on June 26, 2021.

A community information meeting was held on July 26, 2021. Copies of the attendees list, presentation materials, notification list and mailer were provided to staff. Additionally, staff was provided both minutes from the meeting and follow up communication to all attendees.

Site Analysis:

The site is currently 1.6 miles from Fruita's City square. It is currently irrigated and used to pasture livestock, it has no significant improvements. The property is bounded by an elementary school, single family detached residential lots and agricultural uses. Oak Creek Estates, Burenheide Estates I, Monument Glen, Brandon Estates, and the Holly Park mobile home are located to the south and west.

The property was annexed and subsequently zoned PUD in 2002 via City of Fruita ordinance 2002-17. The PUD allows up to 20 units on the entire property and is not an overlay zone. In 2018, Burenheide II subdivided the 29.5-acre site for a new elementary school. Monument Ridge opened in 2020 at the corner of Freemont and K.4 Road. The Mesa County Valley D51 School district informed our team that they intended to dedicate their eastern 2 acres to the city as a park and would still be interested in donating that property. The 2-acres is currently irrigated but undeveloped.

The Fruita Development Code indicates parks and open spaces should be collocated with existing or planned school sites. While the existing site design has a park internal to the site, a pedestrian connection is stubbed to a future park adjacent to the west side of the site plan.

The city boundary follows the site on the north and east boundary. The properties to the northand east are in the county.

Parcels surrounding the existing property:

- North There is one property to the north, 1154 18 ½ Road. It is outside the city boundary located in Mesa County. It is zoned Agricultural, Forestry, Transitional District with single family residential and agricultural land uses. Its future land use is Residential 4-8.
- East Properties to the east include:1149, 1894, 1890, and 1893 19 Road. They are outside the city boundary in Mesa County. They are zoned Agricultural, Forestry, Transition with single family and agricultural land uses. Their future land use is Residential 4-8.
- South Properties to the south are include: 510 & 512 Fremont Street, 1589, 1593, 1611 Myers Lane, and 1130 18 ½ Road. All are zoned PUD and have a single-family land use. 1180 18 ½ Road is also agricultural. Their future land use Residential 4-8
- West: There are two properties to the west. One is 1501 K 4/10 Road (Mesa County Valley School District 51 Monument Ridge Elementary School), it is zoned PUD, and its future land use is Community/Recreational. The second is 686 Andromeda Way which is zoned Community Residential and has a Residential 4-8 land use designation.

Compliance with Fruita in Motion Comprehensive Plan 2020:

Fruita in Motion, the City's recently adopted comprehensive plan sets a vision of an inclusive city where people live, work and play. It highlights the following values and themes: "Community Values:

- Fruita is a place where children, adults, and the elderly feel safe walking and biking to schools, parks or downtown.
- Fruita is committed to a land use pattern and supporting policies that promote access to housing across the income spectrum of its residents."

"Themes":

- Efficient Development.
- Community First, Tourism Second
- Connectivity
- Strategic Economic Development"

The Fruita Mews attainable residential development implements the community values, themes and vision identified in the City's comprehensive plan. It will increase the supply of attainable housing and create a more inclusive housing stock allowing employees of local businesses to move to the city, and in turn encouraging the vision of a city where residents reside in the city in which they work and play.

"Fruita's housing stock is getting more homogenous and more expensive. As a community that prides itself on being inclusive, this ethos should extend to providing types of housing for people of different ages, income ranges, family structures, and aesthetic preference. Allowing and encouraging more apartments and/or townhomes in appropriate locations could contribute to more affordable housing options." (Page 39, Fruita in Motion)

Response: Fruita Mews will provide 50 rental homes attainable to people earning between 30 to 120 percent of the area median income in one bedroom, two bedroom and three-bedroom townhomes.

"Goal #4: Allow and encourage a diversity of housing types to fit the needs of the Fruitacommunity and provide the diverse "funky" character that is treasured by residents." (Page 39, Fruita in Motion) and

"Economic Development Goal #9. Support flexibility in zoning and the development of diverse housing types as part of an economic sustainability strategy." (Page 58, Fruita in Motion)

Response: The Fruita Mews diversifies the City's housing stock which today primarily consists of small single homes.

"Workforce — Local businesses are experiencing a shortage of workers especially in retail, food and beverage, and tourism sector jobs. This affects customer service and visitors' and residents' experience at local businesses. The availability and cost of suitable rental housing was cited as a major factor." (Page 50, Fruita in Motion)

Response: Fruita Mews will create not just suitable, but high-quality rental housing within two miles of Fruita's Downtown. With the mix of 1,2- and 3-bedroom homes with eligible tenant's incomes ranging between 30-120% of the area median income).

"The City of Fruita encourages infill over sprawl and development within the existing city limits and Urban Growth Boundary (UGB). Efficient development reduces the demand for infrastructure and city services, supports community connectivity, and encourages a thriving downtown core." (Page 8, Fruita in Motion)

Response: The site is in the urban growth boundary. It was annexed into the city in 2002. In 2020, construction finished on the Monument Ridge Elementary School, a public school that is

part of the Mesa County School District 51. With a new elementary school, a new collector road, and new infrastructure the property has become more feasible and desirable for development. Development will efficiently utilize existing infrastructure and services.

In addition, Fruita's predominant development density is 4 units per acre. Our team plans to build a greater density creating a more efficient use of land than the predominant development type. Locating more development (higher densities) adjacent to schools will encourage students walking to school, promoting health and the environment. Developing this property at a density greater than base density identified in the City's future land use plan will allow development that is more efficient than sprawling development farther away from existing City infrastructure.

Development of this property will support efficient, compact development in the City and provideneeded housing for City residents.

<u>Community First, Tourism Second:</u>

"The City of Fruita prioritizes its residents and provides them a high quality of life. Tourists are attracted to Fruita for this and the opportunity to "play like a local". (Page 5, Fruita in Motion)

Response: As envisioned, the site plan will create a significant benefit to existing and future residents of the Fruita Mews. Residents will have high quality attainable housing with access to a community center, park areas, trails and children will be able to walk to school. Ample landscapewill create a livable community that future residents want to call home.

"Affordability issues are greatest among renters in Fruita, with about half of all renters paying more than 30% of their income towards housing costs. This is defined as being cost burdened, wherein a household is paying too much towards housing. The rental supply in Fruita is extremely limited with essentially zero vacancy, allowing landlords to charge higher rents. The percentage of renters in Fruita has increased, even though most housing being built is in the form of single-family homes. Some people may be renting single-family homes by choice; for others it may be the only option and they would prefer a lower cost option such as an apartmentor duplex. Housing affordability issues affect the ability of local businesses to attract and retain employees. This is a threat to economic sustainability if left unchecked." (Page 12, Fruita in Motion)

Response: The Fruita Mews will provide enormous public benefit to the community not only through the economic activity generated but more importantly because sustainable, well designed, attainable housing is in everyone's best interest in the community. Workforce housing will provide stable housing for essential workers (teachers, fire fighters, healthcare workers, etc.) and the city's vulnerable population. Local merchants will not have to pay higher wages to attract employees needing to commute to Fruita.

"Identify vacant land or foreclosed properties within city limits and/or UGB and consider buying and then providing this land at low or no-cost to developers as an infill incentive or for affordable housing." (Page 37, Fruita in Motion)

Response: Fruita Mews will further the goals in the comprehensive plan without requiring the purchase of property. The site selection is consistent with the desires in Land Use + Growth.

Connectivity

"It is easy for vehicles, cyclists, and pedestrians to get around Fruita and to visit local destinations. The City of Fruita offers a safe, intuitive, and well connected on- and off-street trail network for pedestrians and cyclists." (Page 5, Fruita in Motion)

Response: The proposed development will include sidewalks and pedestrian trails to extend the City's existing transportation network. The Mews will create a pedestrian/bicycle connection to the adjacent Monument Ridge Elementary School and proposes an internal trail multimodal trail that stubs a connection to adjacent future multimodal trail located on the Main Line Grand Valley Canal.

Economic Development:

"Fruita's approach to economic development focuses on expanding existing businesses while also making Fruita an attractive place to live and do business. Rather than compete with Grand Junction, Fruita is strategic in recruiting businesses that are well-suited for the Fruita community." (Page 5, Fruita in Motion)

Response: A key finding of Chapter Two, Community Snapshot, of the Comprehensive Plan stated that housing growth in Mesa County is accelerating, but Fruita's housing stock is growing relatively slowly. Grand Junction issued an average of 280 new construction building permits annually from 2010 to 2018. In 2018, there were nearly 500 new housing starts there. InUnincorporated Mesa County, there were nearly 200 new housing starts annually during this time and nearly 300 in 2018. In contrast, Fruita has issued an average of 62 new construction building permits per year, with 95 in 2018.

The Mews will increase workforce housing opportunities allowing Fruita businesses to compete for employees that prefer not to commute. Creating additional housing units will also create a more inclusive community where more residents can live and work.

Site Access and Circulation

Vehicular access to the site is provided from the extension of K 4 Road. The K 4 collector will proceed east west through the property to the eastern property line. The site plan stubs K 4 into at the eastern edge of 1138 18.5 Road.

The Development will meet or exceed the affordable housing off street parking ratios in Section 17.39 of the Fruita Municipal Code (FMC). The proposed site plan has 45 off-street surface parking spaces for residential units. Parking is alsoproposed at the community center. Guest parking will be primarily located on street. All parking will comply with the dimensional requirements in the Fruita Municipal Code.

Availability of Utilities

All utilities are available to the site and will be extended into Fruita Mews. The proposed project will not cause any special or unusual demands on utilities. All required and necessary utilities shall be provided concurrent with development of the subjectproperty. Utility providers for the development have the capacity and willingness to serve the development. Public facilities such as medical, schools, parks and public safety are available toserve development on this site within 1-2 miles. All utilities shall be

Burenheide Planned Unit Development Amendment #1

Project Narrative

constructed to meet the service providers specifications. Utility providers for the site are as follows:

• Sewer: City of Fruita

Water: Ute Water Conservation DistrictDrainage: Grand Valley Drainage District

• Electric: Grand Valley Power

• Irrigation: Grand Valley Irrigation Company

<u>Development Schedule:</u>

The Fruita Mews will be constructed in a single filing.

ORDINANCE 2022-07 EXHIBIT C

FRUITA MEWS PLANNED UNIT DEVELOPMENT GUIDE

Fruita Mews PUD Guide Introduction

The purpose of the Fruita Mews Planned Unit Development Guide is to serve as the governing regulation which will control the development of Fruita Mews, which amends a 7.62-acre northeast portion of 1138 18 ½ Road within the Burenheide PUD, adjacent to the new Monument Ridge Elementary School, north of K.4 Road. This guide will serve as the zoning regulations for the PUD amendment and is conformance with the Fruita Municipal Code.



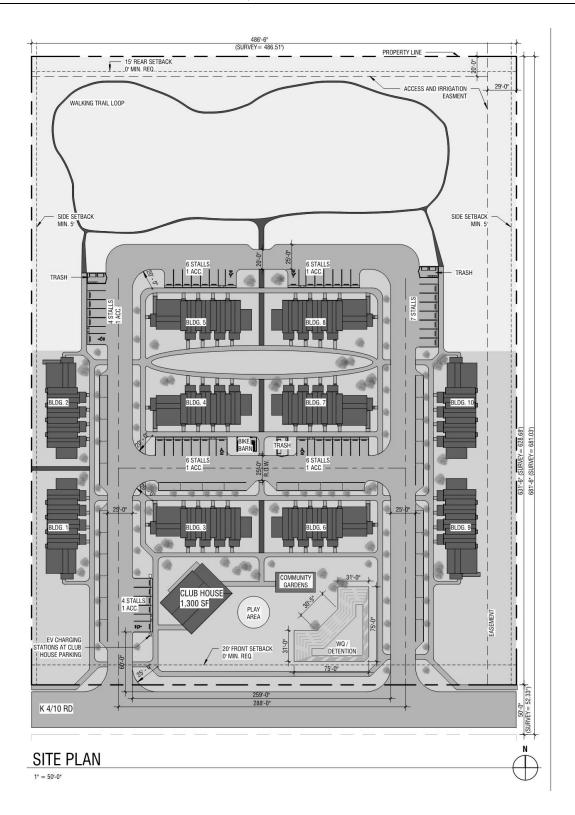
Figure 1: Fruita Mews PUD is located in a portion of 1138 18.5 Road (Burenheide PUD) highlighted in gray.

The Fruita Mews PUD Guide amends the existing Burenheide PUD (Ordinance 2002-17 recordation #2077021 on September 19, 2002) to accommodate an attainable housing development consisting of 50 townhomes.

Statements of Administrative Approvals

- This Fruita Mews PUD Guide accompanies a zoning map amendment (rezone) for a 7.62-acre portion of the existing Burenheide PUD to accommodate a new single-family attached attainable housing community known as "Fruita Mews". The amendment includes changes in siting, bulk of structures, height and character of the site that was not foreseen at the time of the adopted Burenheide PUD in 2002.
- All subdivision plats within the Fruita Mews PUD Guide shall be considered Minor Subdivisions and administratively approved per the Fruita Land Use Code.
- Per the Fruita Land Use Code all site plans within the Fruita Mews PUD shall be administratively approved.
- Amendments to the Fruita Mews PUD shall be administratively approved for any minor changes in location, siting and bulk of structures, or height or character of structures required by

engineering or other circumstances not foreseen at the time the Planned Unit Development or Planned Unit Development Guide was approved per the Fruita Land Use Code. The percentage of allowed administrative adjustments/modifications are identified in Section 17.23.020 Administrative Modifications as listed in Table 17.23.020.C: Allowed Administrative Adjustments.



The Fruita Mews PUD is a community consisting of 50 single-family attached homes (townhomes) with open space and public trails. The Fruita Mews will have a park-like setting with tree-lined streets, open-spaces and trails that circulate internally and to the adjacent Monument Ridge Elementary School, and a large natural growth open space trail loop that will be designed to eventually connect to the proposed Main Line Grand Valley Canal Trail. The site will have community gardens, secure bike storage "bike barn", a bike maintenance and cleaning station, BBQ/picnic area, nature play areas and a structured playground area. The site has a gross density of 7 dwelling units per acre. Development amenities will include a community/ clubhouse building.

Phasing

The Fruita Mews community will be developed in a single phase.

Current PUD

The Fruita Mews PUD Guide accompanies this PUD amendment request, that includes changes in siting, bulk of structures, height and character of the site that was not foreseen at the time of the adopted Burenheide PUD (Ordinance 2002-17 recordation #2077021 on September 19, 2002). Deviations from the underlying bulk standards have been shown in the comparison table below.

No changes to the uses by right in the Burenheide PUD are being proposed with the PUD amendment for Fruita Mews.

Uses by Right:

- 1. Residential single-family detached dwellings
- 2. Residential single-family attached dwellings
- 3. Live/work home occupation units which combine residential and commercial uses in a single building
- 4. Regional detention/retention pond on outlying lot
- 5. Undeveloped space that may be used as part of the current ranching operation
- 6. Model Homes
- 7. Vehicular private driveways
- 8. Private access lanes
- 9. Temporary construction staging sites
- 10. Public Roads and utilities including cul-de-sacs, utility improvements, lines and mains, facilities, services and buildings
- 11. Additional uses determined to be similar to uses by rights listed above in the Declaration of Covenants, Conditions and Restrictions and homeowner's Associated agreements.
- 12. Multiple-family dwellings

Bulk Standards	Fruita Mews PUD Amendment	Burenheide PUD
Min. Lot Area	21,780 SF	21,780 SF
SF Attached (townhomes)		
Setbacks		
Front	0' min	25' min.
Garage Front Yard	N/A	25' min.
Side	5' min.	10' min.
Rear	0' min.	20' min.
Max. Building Height	30'	No specific standards
Max. Density	8 dus/ac max.	No specific standards
Max. Lot Coverage	70%	No specific standards

Parking	Required	Provided
Affordable Housing (Section	0.5 spaces per studio or 1-bedroom unit/	
17.37.030 are available for uses	10 (1-bedroom units) = 5 required	75
that advance the City of Fruita's	0.75 spaces per 2-bedroom unit/	
Comprehensive Plan.)	30 (2-bedroom units) = 23 required	
	1.25 spaces per 3-bedroom or larger unit/	
	10 (3-bedroom units) = 13 required	
Total	41	
10% of parking spaces shall be electric vehicle (EV) ready.		

Individual Lot Guidelines and Requirements:

- Landscaping and accessory structure restrictions apply within all drainage easements.
- All fencing is required to comply with the Fruita Land Use Code.

Architectural Character

The architectural design for the Fruita Mews will be a "modern farmhouse" vernacular that relates to the "Mews" definition. Each of the buildings will front a green space or street and will include covered entrance porch that will provide a sense of arrival/place and relate to the pedestrian scale and pedestrian experience along the sidewalks. The townhomes are two-stories in the center and steps down to one story on each end, this provides a variety of roof forms that break down the scale of the building and give each home an identity. The community building and amenities will compliment to the overall style of the project and will become a hub of activities for the community.

The land use within the Fruita Mews PUD Guide area will comply with the Land Use Compatibility Criteria per Section 17.05.080(C) Fruita Land Use Code.

Building Materials

The building materials will consist of painted cementitious siding and trim, with varying exposures and detailing. Roofing will be composite shingles. Residential windows will be vinyl, and windows in the amenity/clubhouse building will consist of metal-clad wood windows.

<u>Townhome Elevations:</u>



FRONT ELEVATION



REAR ELEVATION

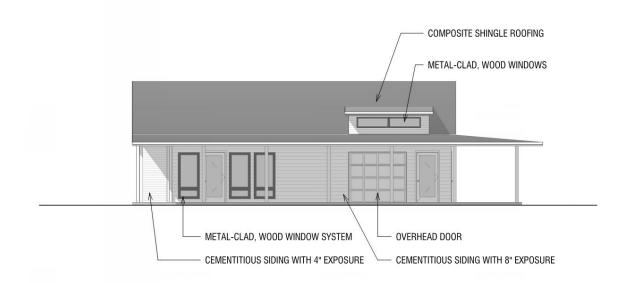


SIDE ELEVATION

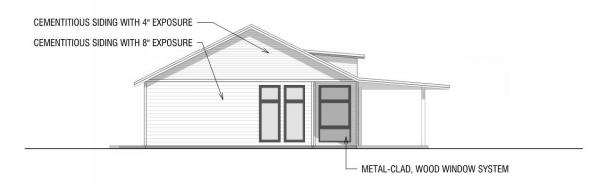


SIDE ELEVATION

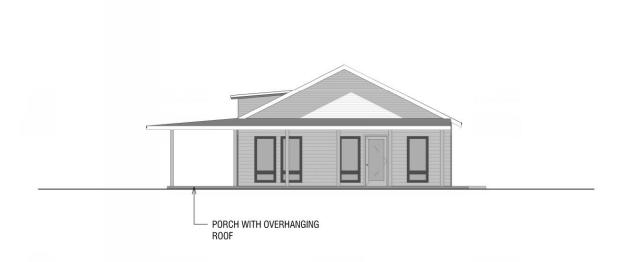
<u>Amenity/Clubhouse Building Elevations:</u>



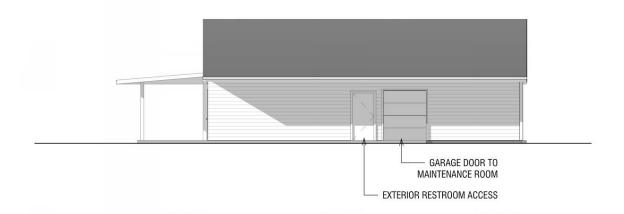
CLUBHOUSE FRONT ELEVATION



CLUBHOUSE SIDE ELEVATION



CLUBHOUSE SIDE ELEVATION



CLUBHOUSE REAR ELEVATION